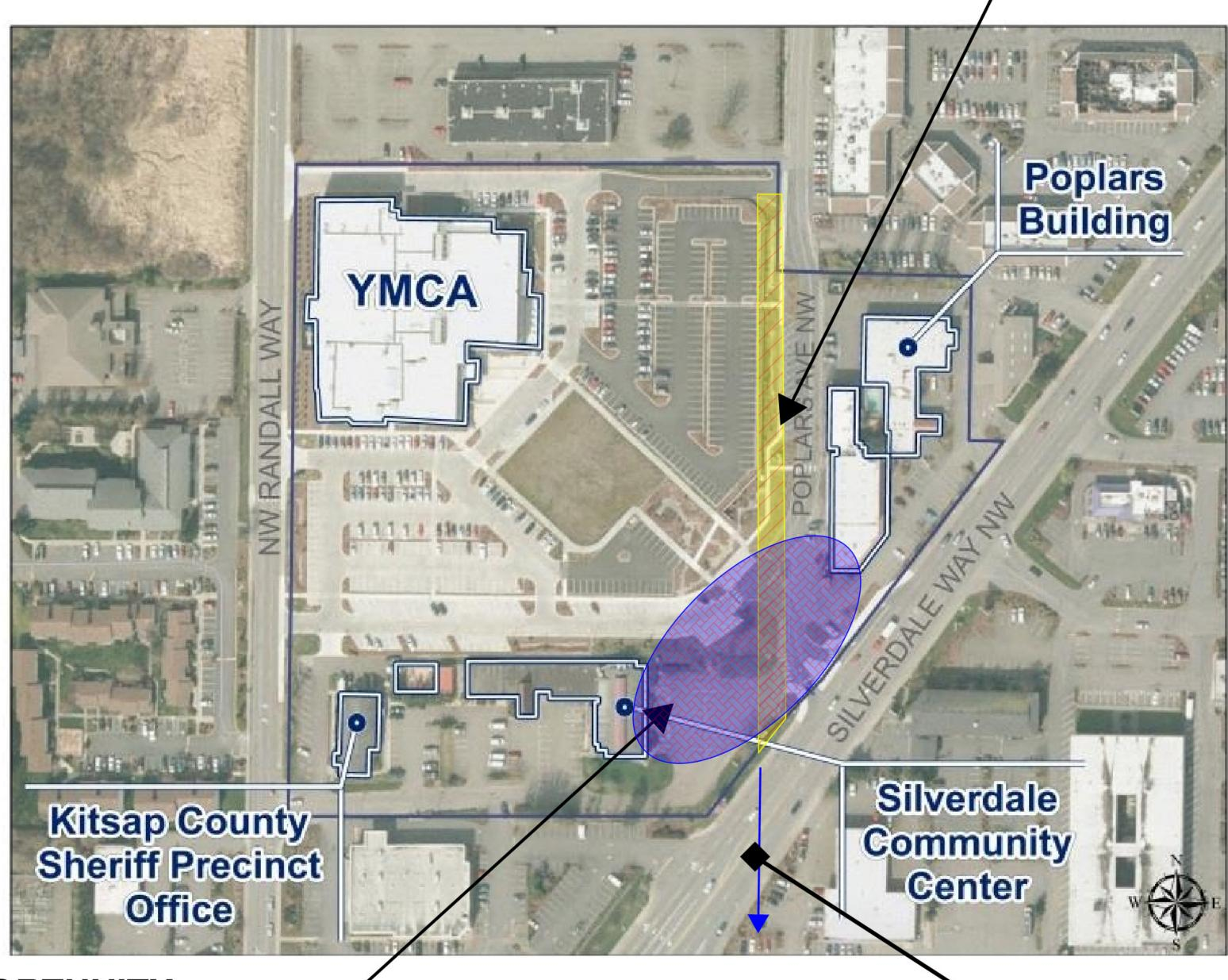
Site Access and Circulation

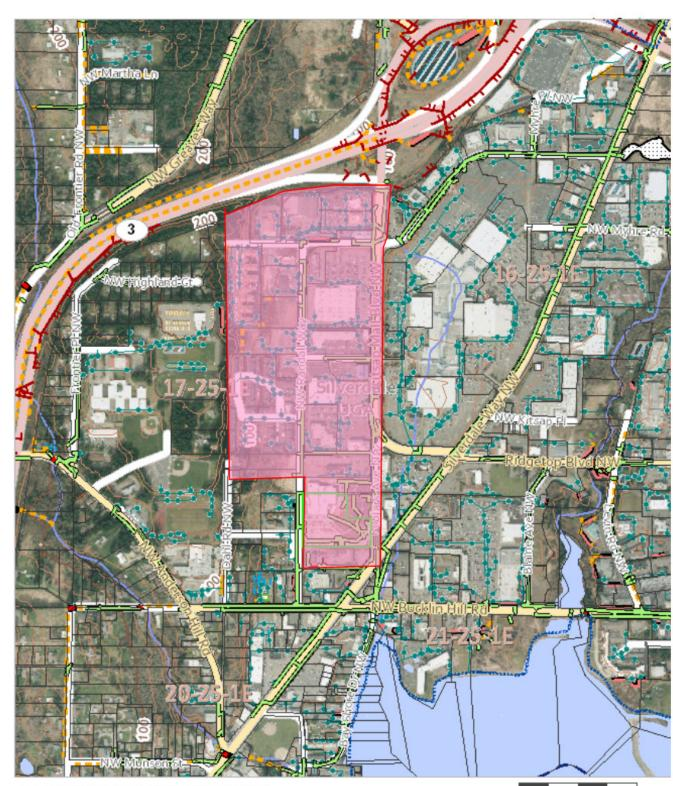


CONSTRAINT:
HIGH GROUNDWATER
LEVELS, MAY LIMIT
STORM WATER LID
OPPORTUNITIES (ENTIRE
CAMPUS)


CONSTRAINT:
PRIMARY UTILITY CORRIDOR,
EXPENSIVE TO RELOCATE



OPPORTUNITY:
STORM WATER/RECYCLED
WATER PARK OPEN SPACE



UPSTREAM STORM WATER
BASIN MAP ~ 90 Acres



CONSTRAINT:
MULTI-STORY
BUILDINGS(S) MAY NEED
WATER-BOOSTER PUMPS
FOR DOMESTIC SUPPLY
AND FIRE SPRINKLERS

CONSTRAINT:
DOWNSTREAM STORM
WATER CAPACITY, MAY
REQUIRE FLOW CONTROL
ON-SITE





